

USGO: NASDAQ | US.GOLDMINING.COM

Corporate Presentation

Rediscovering the Whistler Gold-Copper Project in Alaska

April 2024

Disclaimer



THIS PRESENTATION IS NOT INTENDED AS, AND DOES NOT CONSTITUTE, AN OFFER TO SELL SECURITIES OF U.S. GoldMining INC. (THE "COMPANY" OR "US GoldMining").

No securities commission or other regulatory authority in Canada or any other country or jurisdiction has in any way passed on the merits of this presentation or warranty is made by the Company to that effect. The information in this presentation is not intended to modify, qualify, supplement or amend information disclosed under corporate and securities legislation of any jurisdiction applicable to the Company and should not be used for the purpose of making investment decisions concerning securities of the Company. The Company's disclosure documents are available on the System of Electronic Document Analysis and Retrieval (SEDAR) at www.sedar.com.

Cautionary Note Regarding Forward-Looking Statements and Forward-Looking Information

This presentation includes certain forward-looking statements and forward-looking information (collectively, "forward-looking statement") within the meaning of applicable Canadian and U.S. securities legislation, including the United States Private Securities Litigation Reform Act of 1995. All statements, other than statements of historical fact, included in this presentation are forward-looking statements including, without limitation, statements with respect to future plans regarding the Company's projects, the anticipated business plans and timing of future activities of the Company, the possibility, timing and amount of estimated future production, resource and reserve determination, statements with respect to the price of gold and other metals, and other statements with respect to future plans, objectives or expectations of the Company. Estimates of mineral resources are also forward-looking statements because they incorporate estimates of future developments including future mineral prices, costs and expenses and the amount of minerals that will be encountered if a property is developed. Forward-looking statements are typically identified by words such as: "anticipates," "expects," "believes," "forecasts", "projects", "estimates," "seeks," "plans," "intends", "strategies", "targets", "goals", "focus", "budgets", "schedules", "potential" or variations thereof or statements that certain actions, events or results "may", "could", "would", "might" or "will" be taken, occur or be achieved, or the negative of any of these terms and similar expressions. Forward-looking statements are necessarily based upon a number of assumptions, estimates, beliefs, expectations and opinions as of the date of the disclosure that, while considered reasonable by the Company, are inherently subject to significant uncertainties and contingencies, including, without limitation, that market fundamentals will result in sustained precious metals demand and prices, the receipt of any necessary permits, licenses and regulatory approvals in connection with the future development of the Company's projects in a timely manner, assumptions underlying mineral resource estimates, the availability of financing on suitable terms for the development and continued operation of the Company's projects and the Company's ability to comply with environmental, health and safety laws. Forward-looking statements by the Company are not guarantees of future results or performance, and actual results may differ materially from those in forward-looking statements as a result of known and unknown risks, uncertainties and various other factors. Such risks and uncertainties include fluctuations in precious metal prices, unpredictable results of exploration activities, uncertainties inherent in the estimation of mineral reserves and resources, fluctuations in the costs of goods and services, problems associated with exploration, development and mining operations, changes in legal, social or political conditions in the jurisdictions where the Company operates including with respect to establishing and maintaining social license at the Company's projects, delays in obtaining governmental permits and approvals, lack of appropriate funding, accidents, other risks of the mining industry, risks relating to epidemics or pandemics such as COVID-19 and other risk factors as discussed in the Company's filings with Canadian and U.S. securities regulatory agencies. Should one or more of these risks or uncertainties materialize, or should underlying assumptions or estimates prove incorrect, actual results may vary materially from those anticipated, believed, estimated or expected. The Company cautions readers not to place undue reliance on any such forward-looking statements, which speak only as of the date made. The Company disclaims any obligation to update any forward-looking statements in this presentation, except as otherwise required by law.

Cautionary Note to U.S. Investors Concerning Estimates of Measured, Indicated and Inferred Resources

The Company has prepared disclosure in accordance with Canadian reporting standards, which differ from the requirements of the U.S. Securities and Exchange Commission (the "SEC"). The terms "mineral resources", "measured mineral resources", "indicated mineral resources" and "inferred mineral resources" used in this presentation are in reference to the mining terms defined in the Canadian Institute of Mining, Metallurgy and Petroleum Standards (the "CIM Standards"), which definitions have been adopted by National Instrument 43-101 - Standards of Disclosure for Mineral Projects ("NI 43-101"). Accordingly, information contained in this presentation providing descriptions of our mineral deposits in accordance with NI 43-101 may not be comparable to similar information made public by other U.S. companies subject to the United States federal securities laws and the rules and regulations thereunder. Investors are cautioned not to assume that any part or all of mineral resources will ever be converted into reserves. Pursuant to CIM Standards, "Inferred mineral resources" are that part of a mineral resource for which quantity and grade or quality are estimated on the basis of limited geological evidence and sampling. Such geological evidence is sufficient to imply but not verify geological and grade or quality continuity. An inferred mineral resource has a lower level of confidence than that applying to an indicated mineral resource and must not be converted to a mineral reserve. However, it is reasonably expected that the majority of inferred mineral resources could be upgraded to indicated mineral resources with continued exploration. Under Canadian rules, estimates of inferred mineral resources may not form the basis of feasibility or pre-feasibility studies, except in rare cases. Investors are cautioned not to assume that all or any part of an inferred mineral resource is economically or legally mineable. Disclosure of "contained ounces" in a resource is permitted disclosure under Canadian regulations; however, the SEC normally only permits issuers to report mineralization that does not constitute "reserves" by SEC standards as in place tonnage and arade without reference to unit measures. Canadian standards, including the CIM Standards and NI 43-101, differ significantly from standards in the SEC Industry Guide 7. Effective February 25, 2019, the SEC adopted new mining disclosure rules under subpart 1300 of Regulation S-K of the United States Securities Act of 1933, as amended (the "SEC Modernization Rules"), with compliance required for the first fiscal year beginning on or after January 1, 2021. The SEC Modernization Rules replace the historical property disclosure requirements included in SEC Industry Guide 7. As a result of the adoption of the SEC Modernization Rules, the SEC now recognizes estimates of "measured mineral resources", "indicated mineral resources" and "inferred mineral resources". In addition, the SEC has amended its definitions of "proven mineral resources" and "probable mineral resources" to be substantially similar to corresponding definitions under the CIM Standards. During the period leading up to the compliance date of the SEC Modernization Rules, information regarding mineral resources or reserves contained or referenced in this presentation may not be comparable to similar information made public by companies that report according to U.S. standards. While the SEC Modernization Rules are purported to be "substantially similar" to the CIM Standards, readers are cautioned that there are differences between the SEC Modernization Rules and the CIM Standards. Accordingly, there is no assurance any mineral reserves or mineral reserves are mineral reserves.", "probable mineral reserves", "measured mineral resources", "indicated mineral resources" and "inferred mineral resources" under NI 43-101 would be the same had the Company prepared the reserve or resource estimates under the standards adopted under the SEC Modernization Rules.

TECHNICAL INFORMATION

Tim Smith, the Company's Chief Executive Officer and a qualified person as such term is defined under Item 1300 of Regulation S-K in the United States and Canadian National Instrument 43-101 – Standards of Disclosure for Mineral Projects ("NI 43-101") is a professional geoscientist and member of the Professional Geoscientists Ontario, Engineers and Geoscientists British Columbia and Northwest Territories Association of Professional Engineers and Geoscientists. He has reviewed and approved the scientific and technical information contained herein regarding the Company's Whistler Project.

Refer to the notes the mineral resource statement for project specific technical information. Reference should be made to the full text of the technical reports and other disclosures of each of which is available under the Company's profile at www.sedar.com. Certain information in this presentation regarding the activities of other companies and other market information has been obtained from publicly available information and industry reports. Such reports generally state that the information contained therein has been obtained from sources believed to be reliable, but the accuracy or completeness of such information is not guaranteed. We have not independently verified or cannot guarantee the accuracy or completeness of that information and investors should use caution in placing reliance on such information.

Key Investment Highlights

U.S. * GOLDMINING

- Well positioned with a strong treasury to create value at the 100% owned Whistler project
- 2 Large undeveloped gold-copper deposit in North America with exploration upside
- 3 State led initiative to build the future access road, proposed 2025 construction start
- 4 Management team with proven track record in exploration and resource development
- 5 Exploration permit, camp & infrastructure for year-round exploration
- 6 Drilling confirms continuity of high-grade core extending to surface and open to depth

Experienced Leadership Team

Management & Directors



MANAGEMENT

Tim Smith BSc, MSc (Hon), PGeo Chief Executive Officer

Professional Geoscientist with over 25 years of experience in mineral exploration and mining. A track record of discovery and mine development of major gold systems in Australia and Canada with junior, mid-tier and major mining companies including Goldcorp and Newmont. Previously VP Exploration with Kaminak Gold Corp where he led the field team to the discovery of the Coffee Gold Deposit in Yukon, Canada.

BOARD OF DIRECTORS



Alastair Still BSc (Hon), MSc, PGeo Chair

CEO of GoldMining Inc (GOLD/GLDG) and Director of Technical Services at Gold Royalty Corp (GROY). Former Newmont Director of Corporate Development. Geologist with over 25 years of experience in corporate and project development, exploration and mine operations with Goldcorp, Placer Dome and Kinross.

Garnet Dawson Bsc, MSc, PGeo

Professional Geologist with over 30 years in exploration and mining with senior and junior mining companies in the Americas, Europe and Asia.

Previous CEO and current Board Member of GoldMining Inc.



Aleksandra Bukacheva

Capital markets and finance professional focused on the metals and mining industry. Former top-ranked equity research analyst for BMO Capital Markets. Also served in executive and director roles for several private and public resource companies.



Laura Schmidt

BSc, MSc, JD, PE

Global executive with over 30 years of experience in the resource industry.

Ms. Schmidt has held numerous senior positions with Shell, including as V.P.

Alaska. Ms. Schmidt retains her primary residence in Alaska.



Dr. Ross Sherlock PhD, PGeo

Professional geologist with more than 30 years' experience, including senior positions with Kinross and Gold Fields. Dr. Sherlock is currently Professor and Director of the Mineral Exploration Research Centre at Laurentian University in Sudbury, Ontario.



Lisa Wade

BSc, MSc

Environmental engineer with over 25 years of experience in the mining industry including as former Vice President, Environmental, Reclamation and Closure for Goldcorp. Ms. Wade is an entrepreneurial businessperson who also serves on the Montana Tech Alumni Industrial Advisory Board.



U.S. GoldMining at a Glance

U.S. * GOLDMINING

Tight Share Structure and Funded for Growth

Capital Markets Overview (US\$M)

Share Structure ⁽¹⁾	
Issued & Outstanding	12.4M
Warrants	1.7 M
Options	0.08 M
Fully Diluted	14.2 M
Market Data ⁽²⁾	
Share Price (USGO: NASDAQ)	\$7.15
Warrant Price (USGOW: NASDAQ)	\$1.30
Market Cap.	\$88.7 M

\$101.5 M

Institutional Support – IPO Syndicate

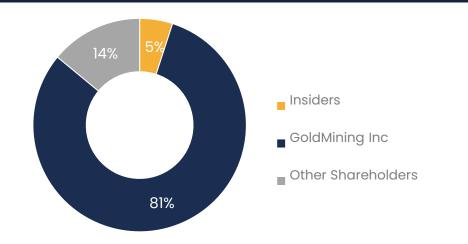








Shareholder Structure⁽¹⁾



Fully Diluted Market Cap.

U.S. * GOLDMINING

Rediscovering the Whistler Gold-Copper Project

WHISTLER GOLD-COPPER PROJECT

Three gold-rich porphyry deposits

Combined 3.0 Moz AuEq Indicated + 6.4Moz AuEq Inferred*

Fully permitted for exploration, drilling commenced 2023

100% owned 53,700-acre property on State land

100 miles northwest of Alaska's largest city Anchorage

 State led "Roads to Resources" program to unlock mineral potential in district

High-grade core provides optionality



^{*}Note: See Appendix for details on mineral resource estimate as detailed in the technical report "S-K 1300 Technical Report Summary Initial Assessment for the Whistler Project, South Central Alaska" with an effective date of Sep 22, 2022, available under the Company's profile at www.sec.gov, and the technical report titled "NI 43-101 Mineral Resource Estimate for the Whistler Project, South Central Alaska" with an effective date of Sep 22, 2022, available under the Company's profile at www.sedar.com
AuEq = 'Gold Equivalent' which comprises gold + copper + silver combined and expressed as gold grams per tonne

Investment Highlights

U.S. ** GOLDMINING

Whistler is Primed for Rediscovery

3.0 Moz AuEq INDICATED RESOURCE 6.4 Moz AuEq INFERRED RESOURCE	A significant sized and high-quality gold-copper project located in Alaska, U.S.A. Undeveloped projects of this scale are increasingly scarce
District Scale Multiple Avenues of Growth	Emerging West Susitna Mining District has significant exploration potential
Strong Technical Team	Management Team with a track record of discovering and developing significant gold projects
Access to Capital	Successful US\$20 million IPO demonstrates strength of Management and Board to access capital
Permitted & Ready to Unlock Value	Well positioned with a strong treasury and experienced management team to create value at the project

Note: See Appendix for details on mineral resource estimate as detailed in the technical report "S-K 1300 Technical Report Summary Initial Assessment for the Whistler Project, South Central Alaska" with an effective date of Sep 22, 2022, available under the Company's profile at www.sec.gov, and the technical report titled "NI 43-101 Mineral Resource Estimate for the Whistler Project, South Central Alaska" with an effective date of Sep 22, 2022, available under the Company's profile at www.sec.gov, and the technical report titled "NI 43-101 Mineral Resource Estimate for the Whistler Project, South Central Alaska" with an effective date of Sep 22, 2022, available under the Company's profile at www.sec.gov, and the technical report titled "NI 43-101 Mineral Resource Estimate for the Whistler Project, South Central Alaska" with an effective date of Sep 22, 2022, available under the Company's profile at www.sec.gov, and the technical report titled "NI 43-101 Mineral Resource Estimate for the Whistler Project, South Central Alaska" with an effective date of Sep 22, 2022, available under the Company's profile at www.sec.gov, and the technical report titled "NI 43-101 Mineral Resource Estimate for the Whistler Project, South Central Alaska" with an effective date of Sep 22, 2022, available under the Company's profile at www.sec.gov, and the technical report titled "NI 43-101 Mineral Resource Estimate for the Whistler Project, South Central Alaska" with an effective date of Sep 22, 2022, available under the Company of the Whistler Project, South Central Alaska" with an effective date of Sep 22, 2022, available under the Whistler Project, South Central Alaska" with an effective date of Sep 22, 2022, available under the Whistler Project, South Central Alaska" with an effective date of Sep 22, 2022, available under the Whi

Whistler Project Mineral Resource Estimate

Large Gold Inventory with Significant Copper Component

Classification	Million		Gr	ade*		Contained Metal*						
	Tonnes (Mt)	Gold g/t	Silver g/t	Copper %	AuEq g/t	Gold Moz	Silver Moz	Copper Mlbs	AuEq Moz			
Indicated	118.2	0.51	2.19	0.16	0.79	1.94	8.33	422.0	2.99			
Inferred	317.0	0.46	1.58	0.10	0.63	4.67	16.06	711.0	6.45			

^{*}At \$10.50/tonne cutoff (except Raintree Underground at \$25/t) See Appendix for details on mineral resource estimate.

- Resource modelled from 70,000 metres of diamond core drilling
- Three Deposits: Whistler, Raintree and Island Mountain
- Gold Resources of 1.9 Moz Indicated and 4.7 Moz Inferred
- Copper Resources of 422 Mlbs Indicated and 711 Mlbs Inferred
- Exploration upside at multiple targets
- Effective Date: September 22, 2022

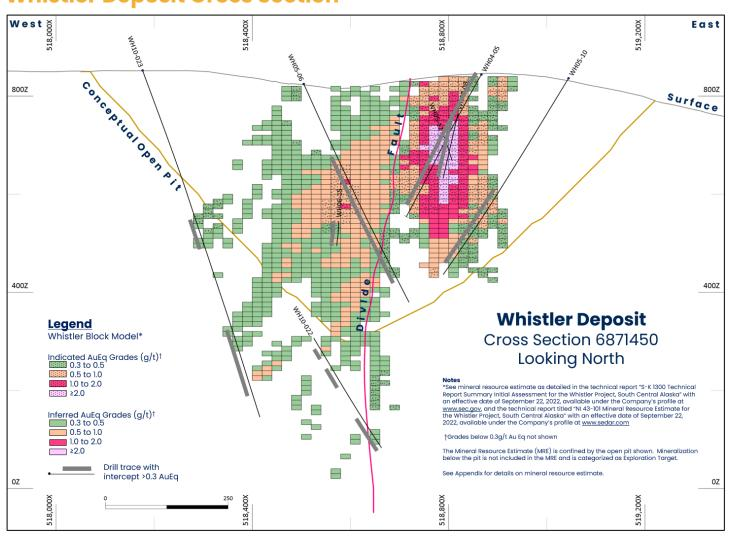



Whistler Deposit

U.S. ** GOLDMINING

Sparsely Drilled, Robust High-Grade Core

Whistler Deposit Cross Section

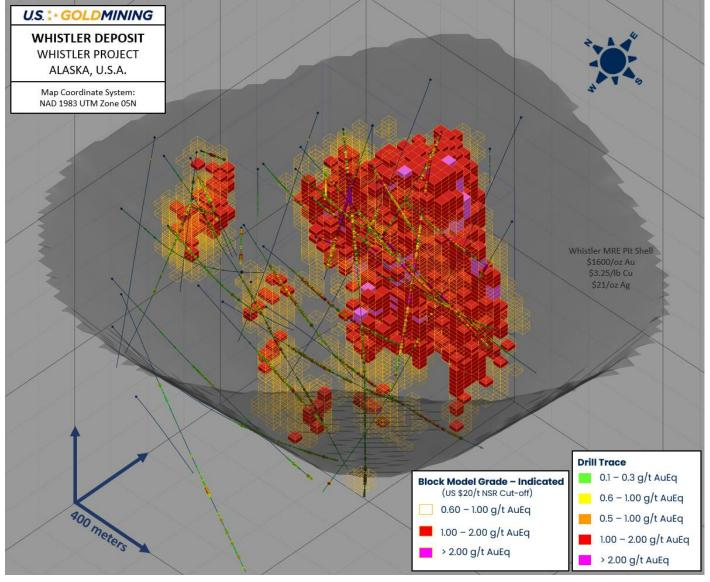




Whistler Deposit

U.S. ** GOLDMINING

High-Grade Core



- Whistler deposit mineral resource block model at elevated \$20/t cut-off (or equivalent to approximately 0.6g/t AuEq).
- The resource block model image highlights the size and continuity of the high-grade core of the Whistler deposit.
- Solid blocks colored red and magenta comprise grades of 1.0-2.0g/t AuEq and >2.0g/t AuEq, respectively.
- Continuity of high-grade mineralization could be better defined with additional drilling.

Whistler Project

Resource Sensitivity (43-101 & SK-1300)

Whistler Project MRE at \$10.50/t*

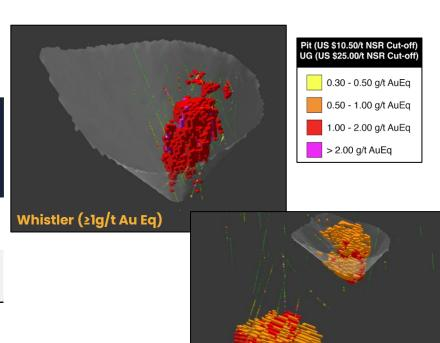
Classification	Million		Gr	ade*		Contained Metal*						
	Tonnes (Mt)	Gold g/t	Silver g/t	Copper %	AuEq g/t	Gold Moz	Silver Moz	Copper Mlbs	AuEq Moz			
Indicated	118.2	0.51	2.19	0.16	0.79	1.94	8.33	422.0	2.99			
Inferred	317.0	0.46	1.58	0.10	0.63	4.67	16.06	711.0	6.45			

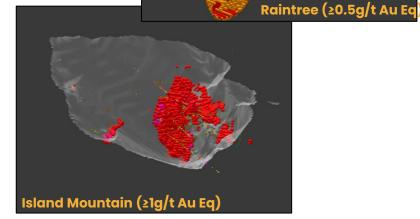
Whistler Project MRE at \$20/t*

Classification	Million		Gr	ade*		Contained Metal*					
	Tonnes (Mt)	Gold g/t	Silver g/t	Copper %	AuEq g/t	Gold Moz	Silver Moz	Copper Mlbs	AuEq Moz		
Indicated	65.6	0.73	2.39	0.20	1.06	1.54	5.05	286	2.24		
Inferred	127.9	0.71	2.03	0.13	0.93	2.93	8.33	356	3.82		

^{*} Open Pit cut off; except Raintree Underground at \$25/t See Appendix for details on mineral resource estimate, including grade sensitivity tables, as detailed in the technical report "S-K 1300 Technical Report Summary Initial Assessment for the Whistler Project, South Central Alaska" with an effective date of Sep 22, 2022, available under the Company's profile at www.sec.gov, and the technical report titled "NI 43-101 Mineral Resource Estimate for the Whistler Project, South Central Alaska" with an effective date of Sep 22, 2022, available under the Company's profile at www.secdar.com.







U.S. ** GOLDMINING

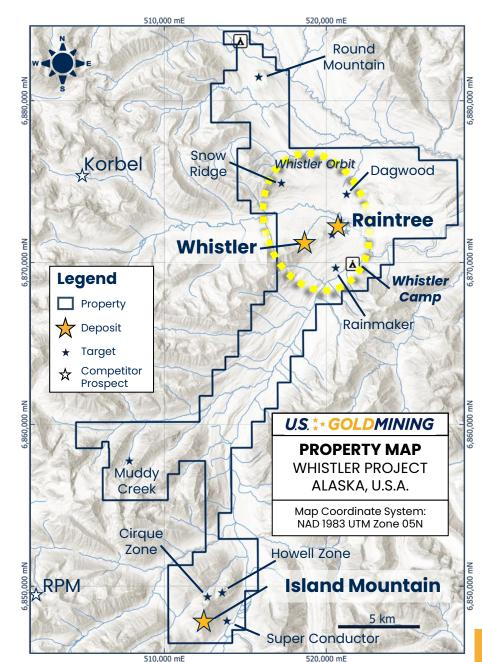
2023 – 2024 Exploration Program

10,000 meter drilling program underway

Exploration strategy to optimize growth potential & quality of existing resources

Focus on flagship Whistler Deposit & Whistler Orbit

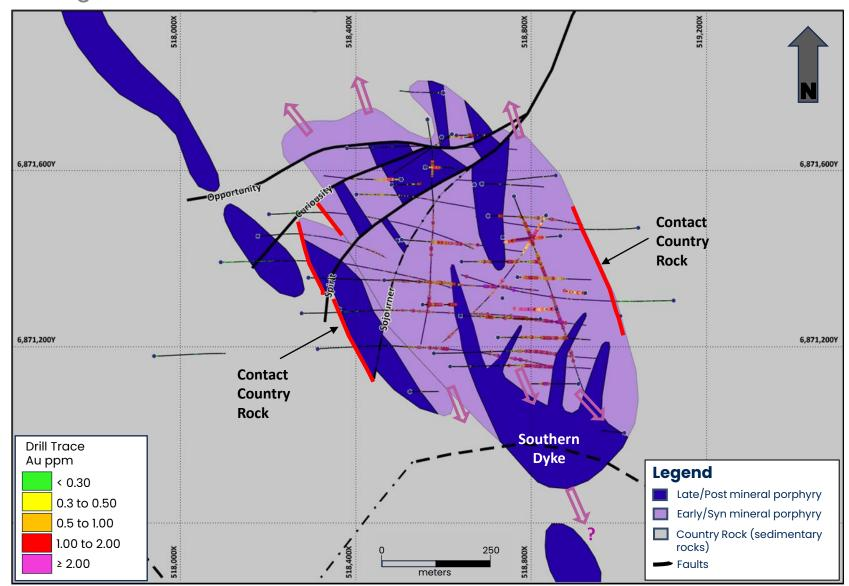
- 1. Wingspan Exploration Extensions of existing deposits
 - o Opportunities to expand current resource
- 2. Improve resource confidence Convert Inferred to Indicated
 - o Advance the geological models to improve resource model quality
 - Infill drilling to improve high-grade continuity
- 3. Whistler 'Orbit' Targets Discovery of new satellite resources
 - Exploration & delineation of known porphyry centers
 - Test additional porphyry targets for new discoveries
- 4. Property Generative Exploration New discovery potential
 - Database of historic exploration data for additional porphyry, intrusion-related



Whistler Deposit

U.S. ** GOLDMINING

Geologic Model



Whistler Intrusive Suite

The 'WIS' comprises a composite of productive (mineralized) intrusive phases, cut by late- to post-mineral intrusive phases.

Drilling to date has only constrained the WIS on the east and west margins.

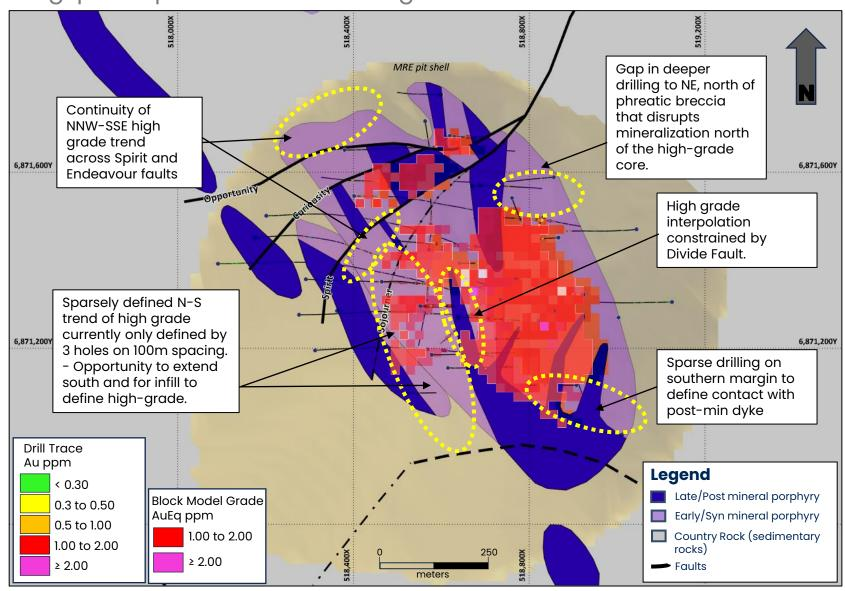
Productive diorite porphyry remains open to north and south (see arrows).

Late-stage dykes wedged apart earlier productive porphyry phases, suggesting potential to locate additional mineralization on opposing contacts.

U.S. ‡∗ GOLDMINING

Whistler Deposit

Wingspan Expansion & Infill - Targets



3D analysis of the distribution of the previous drilling and current mineral resource block model against the WIS geologic model, indicates opportunities (in yellow) to expand and/or connect zones of existing copper-gold mineralization.

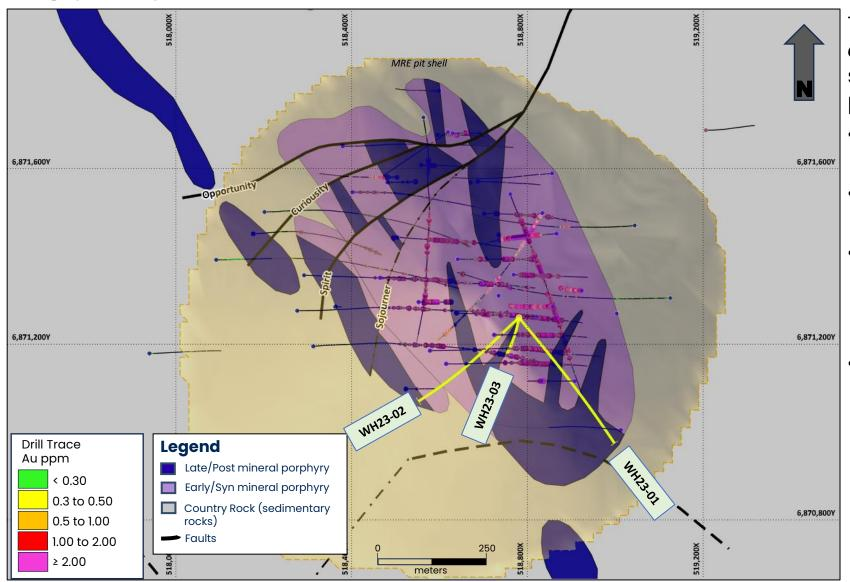
The eastern high-grade core is not adequately drill-defined to the south, nor to the north where mineralization may continue at depth.

The western part of Whistler is only sparsely drilled and remains open to the south along strike, and potentially also to the north of the Rover Fault system.

Whistler Deposit

U.S. ** GOLDMINING

Wingspan Expansion & Infill – 2023 Drillholes



The first three drill holes - totaling approx. 1,700 meters - probed the southern extents of the productive porphyry system, aiming to:

- Expand mineralization laterally and to depth.
- Convert waste to mineralization within the current pit shell.
- Provide improved geological data to interpolate high grade portions within the overall porphyry mineral system.
- Upgrade a portion of the MRE from inferred to indicated classification.

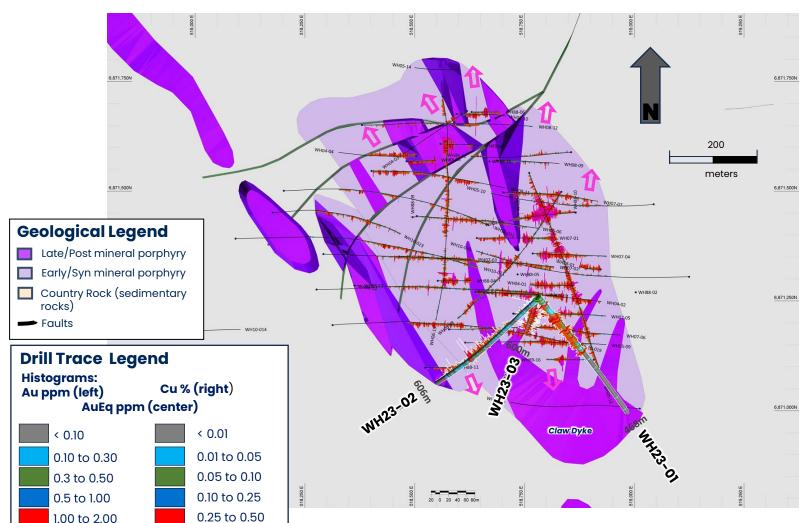
Whistler Deposit

≥ 0.50

≥ 2.00

U.S. ** GOLDMINING

Wingspan Expansion & Infill – 2023 Drillholes



2023 Drill Results

WH23-01: 241.05 meters at 0.60 g/t AuEq

From 1.95 meters depth (0.33 g/t Au, 0.16% Cu and 1.86 g/t Ag)

Confirmed mineralization to surface on south slope, tested southern contact with 'Claw Dyke'

WH23-02: 142.34 meters at 0.51 g/t AuEq

From 305 meters depth (0.17 g/t Au, 0.21% Cu and 1.05 g/t Ag)

Expanded mineralization 100m to south on western hemisphere of IMP, open to south & depth

WH23-03: 547.15 meters at 1.06 g/t AuEq

From 53 meters depth (0.77 g/t Au, 0.17% Cu and 1.55 g/t Ag)

Confirmed continuity of mineralization on southern margin of the 'high-grade core', opportunity to extend mineralization to depth



2.46

2.12

2.73

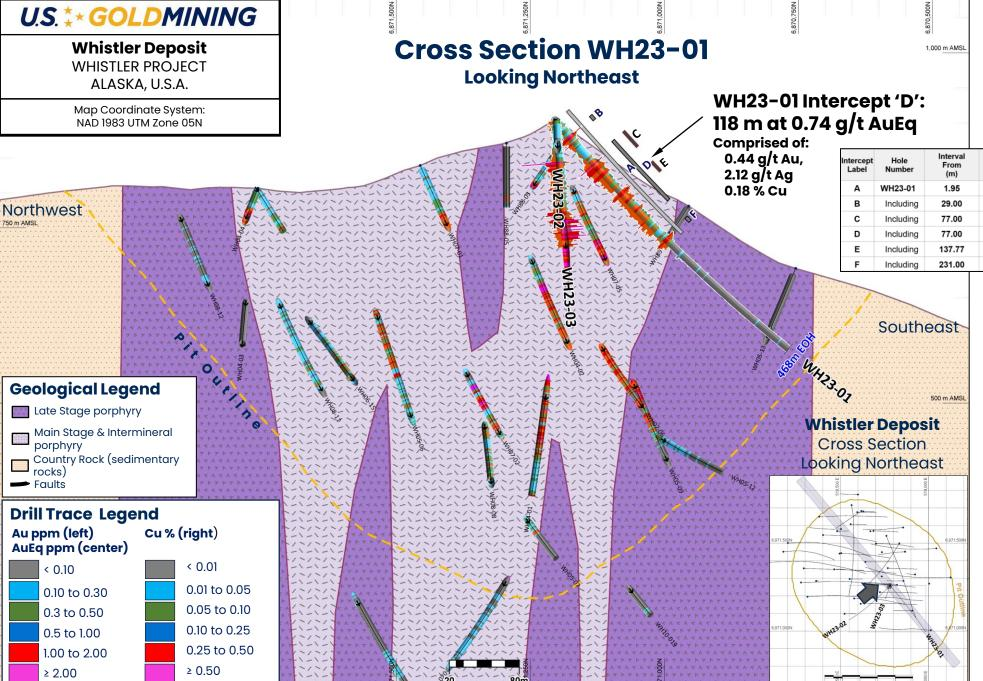
1.35

1.00

0.74

1.06

1.16



WH23-01:

31.00

118.00

19.23

8.00

108.00

195.00

157.00

239.00

Extends mineralization to surface on south slope of Whistler Ridge.

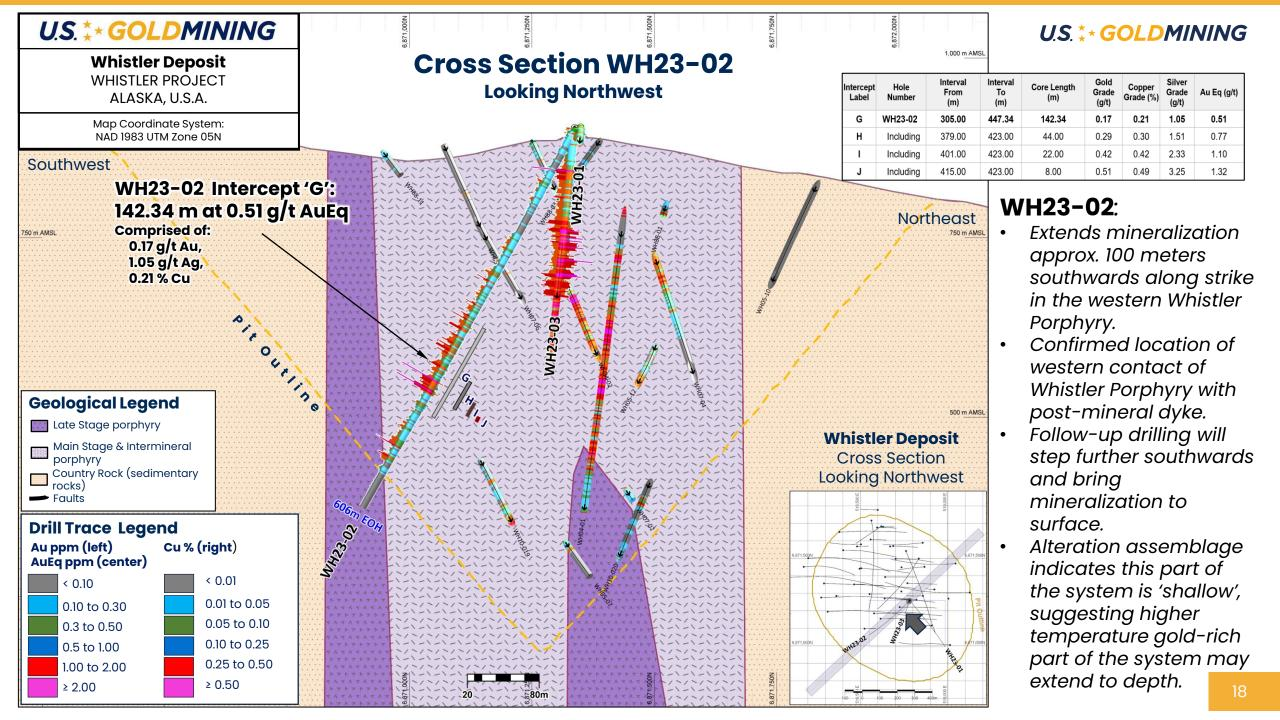
0.75

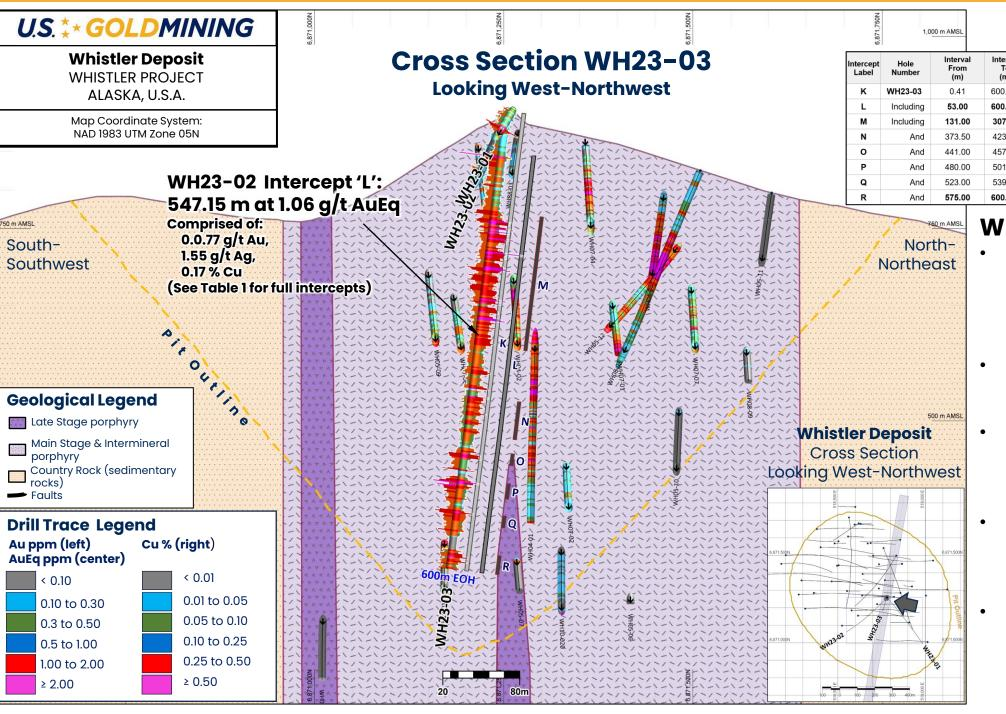
0.77

0.18

0.24

- Confirmed location of southern contact of Whistler Porphyry with the post-mineral 'Claw Dyke.
- Confirmed continuity of grade near surface.
- Should upgrade resource classification.





U.S. ** GOLDMINING

Label	Number	From (m)	To (m)	(m)	Grade (g/t)	Grade (%)	Grade (g/t)	Au Eq (g/t)
K	WH23-03	0.41	600.15*	599.74	0.71	0.16	1.54	0.99
L	Including	53.00	600.15*	547.15	0.77	0.17	1.55	1.06
М	Including	131.00	307.00	176.00	1.24	0.19	1.66	1.55
N	And	373.50	423.00	49.50	0.92	0.11	1.82	1.10
0	And	441.00	457.00	16.00	1.03	0.20	1.64	1.36
Р	And	480.00	501.00	21.00	0.80	0.35	2.11	1.37
Q	And	523.00	539.00	16.00	0.83	0.30	1.14	1.31
R	And	575.00	600.15*	25.15	0.86	0.16	0.93	1.12

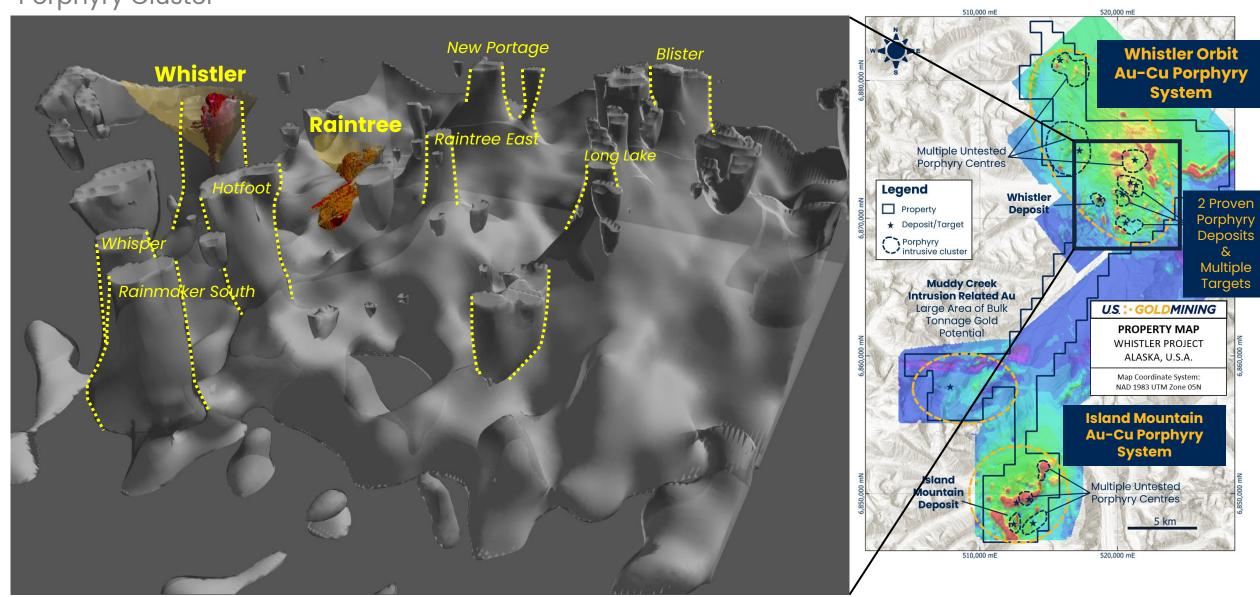
WH23-03:

- Infill hole which confirms continuity of mineralization on the southern margin of the 'high-grade core'.
- Remarkable consistency of grade from 53m depth to EOH.
- Hole ends in strong mineralization indicating probable continuation to depth.
- 2024 drill program will attempt to re-enter and continue to drill below the MRE pit shell.
- Should upgrade resource classification.

Whistler - Raintree Orbit

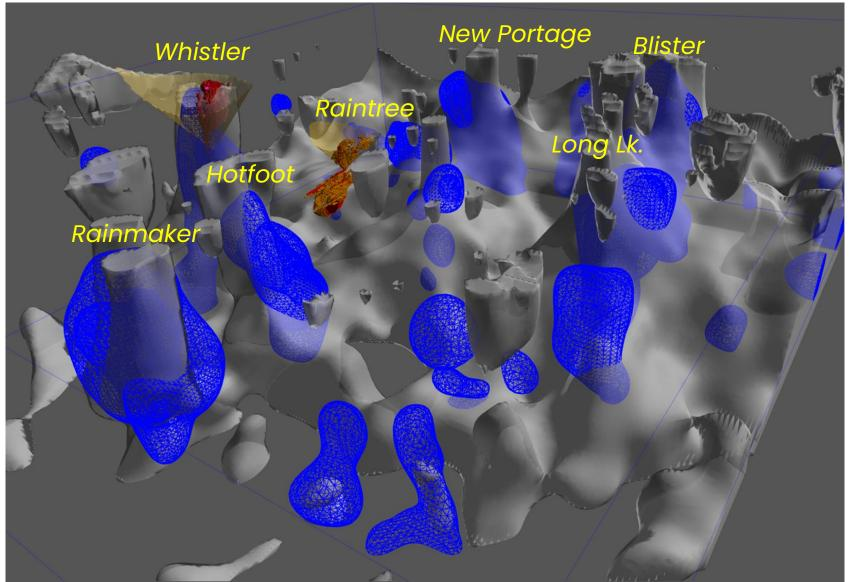
U.S. ** GOLDMINING

Porphyry Cluster



Whistler - Raintree Orbit

New Porphyry Discovery Potential



Magnetic inversion modelling:

- A pronounce vertical cylindrical magnetic anomaly defines the Whistler Deposit host intrusion, emanating from an underlying cupula in the deep causative batholith.
- Numerous additional vertical cylindrical anomalies modelled throughout the Whistler Orbit area suggest potential for more porphyry intrusions.
- Radial symmetry modelling identifies zones of potential hydrothermal alteration associated with some of the additional porphyry intrusions.
- Raintree mineralization style is different than Whistler, comprising a dyke swarm rather than a cohesive intrusive stock.

U.S. ** GOLDMINING

Location & Access

Favorable Terrain for Development

Access

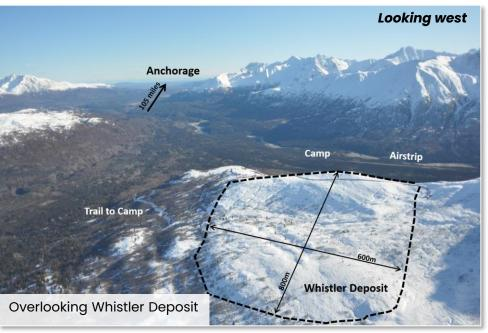
- 105 miles northwest of Alaska's largest city of Anchorage
 - Short flight from Anchorage, Palmer or Willow to all-season airstrip
 - Winter Road for heavy/large equipment access
- Topography amenable for exploration & future mine development
 - Year-round drilling possible and efficient (reduced seasonality)

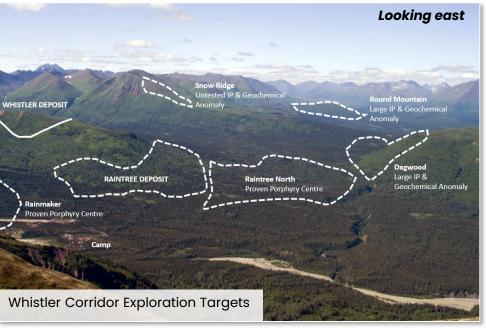
Land Tenure

- The Whistler property totals 377 claims over 53,700 acres
- 100% owned mineral claims on State lands
- Whistler is fully permitted for exploration
- Settled land title with Alaska Regional Native Corporations

Regional Support

- Alaska population concentrated in Anchorage & MatSu valley
- 'Roads to Resources' program proposed 'West Susitna Road'





Proposed Access Road

U.S. ** GOLDMINING

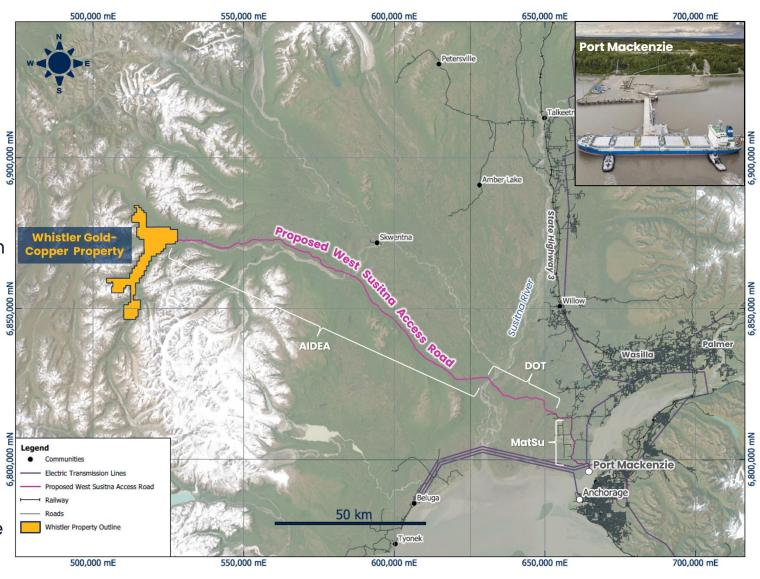
Direct Route from Whistler to Port

Alaska State Initiative

- State US\$8.5M budget for West Susitna Access Road study, being conducted by AIDEA
- Dept of Transport (DOT) plan to build first 15 miles & Susitna River bridge.
 - Proposed 2025 construction start*
- DOT & AIDEA have published several studies which demonstrate economic benefits to Alaska*
- Ongoing engineering design, environmental studies and stakeholder consultation

Proposed Road Design

- Connects Whistler with Port Mackenzie
 - Port is ready built and under-utilized
- Follows the proposed Donlin gas pipeline route
- U.S. GoldMining has partnered with other resource developers to conduct stakeholder engagement



Environment & Social Governance (ESG)

Building Social License to Operate – Continuous and Active Engagement





U.S. GoldMining Inc is committed to meaningful and long-term benefits for all stakeholders

We believe in creating shared value through genuine partnerships, anchored in transparent early engagement with the community and creating economic benefits through hiring and buying locally

We aim to minimize our environmental impacts and put safety first

We conduct business with integrity and hold ourselves to the highest standards, employing responsible mineral exploration practices aligned to global best practices

U.S. GoldMining Inc.

Summary



Strong Treasury to Fund Growth

- Tightly held Share Structure & Supportive Major Corporate Shareholder
- \$20M raised April 2023 IPO
- Experienced Management Team, Exploration and Development Track Record



Resource Stage Gold-Copper Project in U.S.A.

- 100% Owned State of Alaska Claims covering 53,000 acres
- 3.0 Moz AuEq Indicated & 6.4Moz AuEq Inferred Resource
- Near surface large scale gold-copper porphyry deposits, high-grade cores provide optionality



Exploration & Development Track

- Drilling delineating and expanding existing deposits, open to depth
- Porphyry clusters potential for multiple new discoveries
- State of Alaska leading initiative to construct access road, commencing 2025

Appendix

Whistler Project Mineral Resource Estimate

Whistler Project Mineral Resource Estimate



		Cut-off Value	ROM tonnage	In situ Grades In sit						situ Metal		
Class	Deposit	(US\$/t)	(ktonnes)	NSR (US\$/t)	AuEqv (gpt)	Au (gpt)	Cu (%)	Ag (gpt)	AuEqv (koz)	Au (koz)	Cu (klbs)	Ag (koz)
	Whistler	10.5	107,771	26.44	0.79	0.50	0.17	1.95	2,738	1,749	399,396	6,757
	Raintree-Pit	10.5	7,756	20.61	0.67	0.49	0.09	4.88	166	121	14,893	1,216
Indicated	Indicated Open Pit	10.5	115,527	26.05	0.78	0.50	0.16	2.15	2,904	1,871	414,289	7,973
	Raintree-UG	US\$25 shell	2,675	34.02	1.03	0.79	0.13	4.18	89	68	7,690	359
	Total Indicated	varies	118,202	26.23	0.79	0.51	0.16	2.19	2,993	1,939	421,979	8,332
	Whistler	10.5	153,536	19.17	0.57	0.35	0.13	1.48	2,829	1,706	455,267	7,306
	Island Mountain	10.5	111,901	18.99	0.57	0.47	0.05	1.06	2,042	1,701	130,751	3,814
Informed	Raintree-Pit	10.5	11,774	24.28	0.77	0.62	0.07	4.58	291	235	17,988	1,732
Inferred	Inferred Open Pit	10.5	277,211	19.32	0.58	0.41	0.10	1.44	5,162	3,642	604,006	12,851
	Raintree-UG	US\$25 shell	39,772	32.65	1.00	0.80	0.12	2.51	1,284	1,027	107,411	3,208
	Total Inferred	varies	316,983	20.99	0.63	0.46	0.10	1.58	6,446	4,669	711,417	16,060

Notes

See Technical Reports titled "S-K 1300 Technical Report Summary Initial Assessment for the Whistler Project, South Central Alaska" with an effective date of Sep 22, 2022, available under the Company's profile at www.sec.gov; and the "NI 43-101 Mineral Resource Estimate for the Whistler Project" with an effective date of Sep 22, 2022, available under the Company's profile at www.sec.gov; and the "NI 43-101 Mineral Resource Estimate for the Whistler Project" with an effective date of Sep 22, 2022, available under the Company's profile at www.sec.gov; and the "NI 43-101 Mineral Resource Estimate for the Whistler Project" with an effective date of Sep 22, 2022, available under the Company's profile at www.sec.gov; and the "NI 43-101 Mineral Resource Estimate for the Whistler Project" with an effective date of Sep 22, 2022, available under the Company's profile at www.sec.gov; and the "NI 43-101 Mineral Resource Estimate for the Whistler Project" with an effective date of Sep 22, 2022, available under the Company's profile at www.sec.gov; and the "NI 43-101 Mineral Resource Estimate for the Whistler Project White Project

Mineral resources are not mineral reserves and do not have demonstrated economic viability. There is no certainty that all or any part of the mineral resources will be converted into mineral reserves.

The Mineral Resource for Whistler deposit and the upper portions of the Raintree West deposits have been confined by an open pit with "reasonable prospects of eventual economic extraction" using the 150% pit case and the following assumptions:

- Metal prices of US\$1,600/oz Au, US\$3.25/lb Cu and US\$21/oz Ag;
- Payable metal of 99% payable Au, 90% payable Ag and 1% deduction for Cu;
- Offsite costs (refining, transport and insurance) of US\$136/wmt proportionally distributed between Au, Ag and Cu;
- Royalty of 3% NSR;
- Pit slopes are 50 degrees;
- Mining cost of US\$1.80/t for waste and US\$2.00/t for mineralized material; and
- Processing, general and administrative costs of US\$10.50/t.

The lower portion of the Raintree West deposit has been constrained by a mineable shape with "reasonable prospects of eventual economic extraction" using a US\$25.00/t cut-off.

Metallurgical recoveries are: 70% for Au, 83% for Cu, and 65% Ag for Ag grades below 10g/t. The Ag recovery is 0% for values above 10g/t for all deposits.

The NSR equations are: below 10g/t Ag: NSR (US\$/t)=(100%-3%)*((Au*70%*US\$49.273g/t) + (Cu*83%*US\$2.965*2204.62) ; The Au Equivalent equations are: below 10g/t Ag: NSR (US\$/t)=(100%-3%)*((Au*70%*US\$49.256g/t) + (Cu*83%*US\$2.965*2204.62)) ; The Au Equivalent equations are: below 10g/t Ag: AuEq=Au + Cu*1.5733 +0.0108Ag, and above 10g/t Ag: AuEq=Au + Cu*1.5733

The specific gravity for each deposit and domain ranges from 2.76 to 2.91 for Island Mountain, 2.60 to 2.72 for Whistler with an average value of 2.80 for Raintree West.

Numbers may not add due to rounding.